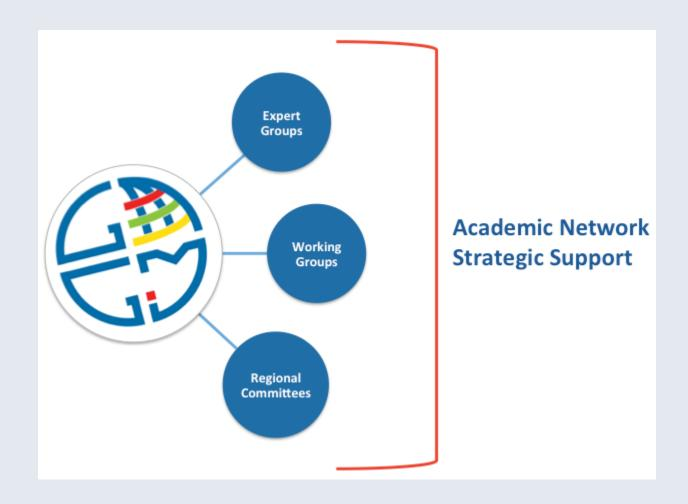


Academic Network Americas - ANA

## **UN-GGIM** Americas Meeting

August 2, 2017

## UN-GGIM - World Academic Network



## **UN-GGIM** Americas

- Initiative of Prof Bheshem Ramlal.
- After conversations with multiple academic members in the region, with the support of Prof. Daniel Páez.
- Proposed to UN-GGIM Americas:
  - Support the Formation of a task team to develop the ANA (Academic Network Americas).
  - Request the Task force to prepare ToR.

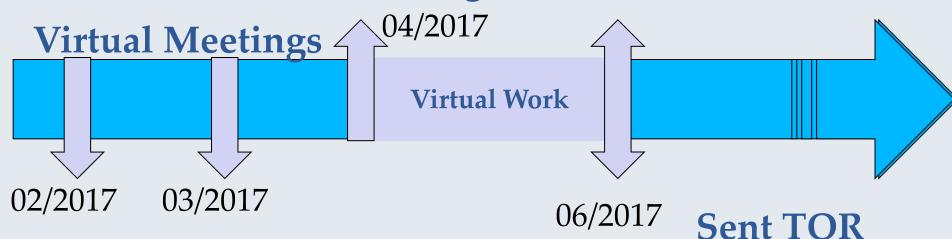
## **Taskforce**

- Daniel Del Cogliano Universidad de La Plata, **Argentina.**
- Daniel Páez Universidad de los Andes, **Colombia**.
- Bheshem Ramlal University of The West Indies, Trinidad y Tobago.
- Jorge Prado, Universidad Nacional Autónoma de **México**.
- Rosario Casanova Universidad de la República, **Uruguay**.



### **Process**







- Over 35 live participants.
- Allowed constitution of the Workforce.

## Second virtual meeting:

• Discuss main ideas of ToR.

to Members

 Invitation to the UN-GGIM Americas Meeting.

## **Process**



Support aims and objectives of the UN-GGIM Americas.

Facilitate access to research and education - producing knowledge (region's languages).

Be a subsidiary of the UN-GGIM World Academic Network.



#### **Functions:**



#### **UN-GGIM** Americas

- **Academic advice**: involving strategic <u>knowledge</u>, <u>research</u>, <u>education</u> and <u>training</u> in geospatial information management.
  - Elaborate academic strategies according to the <u>UN-GGIM Americas Plan of Action.</u>
- **Advise** on UN-GGIM capacity building <u>programs in the Americas region</u>.
  - Identify and inform UN-GGIM concerning gaps in academic knowledge or problems that may exist or arise, and **propose initiatives**, when appropriate, to address such challenges.

#### **Functions:**



## UN-GGIM World Academic Network

- Serve as **subsidiary**, linking World view with Americas needs.
- Identify the challenges and opportunities in which UN-GGIM World Academic Network and UN-GGIM Academic Network Americas can promote inclusion based on an academic response.
- Translate important documents from the World Network
   (Spanish, Portuguese, and French when appropriate).



#### **Functions:**

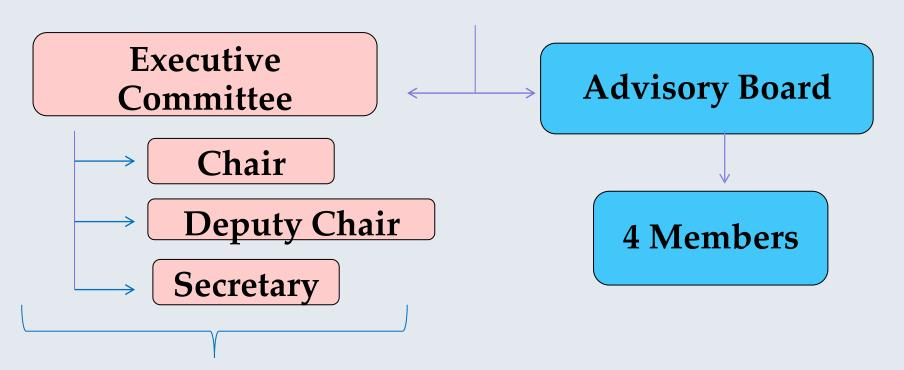
#### **Community**

- **Forum** of dialogue for <u>academics and researchers</u> of GIM community, focused on topics of interest of UN-GGIM Americas.
  - **Build activities** in common with the different centers member.
- **Promote links** with the UN-GGIM Americas Private Sector Network.



- Create an inventory of leading education programs and recommend them to <u>UN-GGIM</u> stakeholders.
  - Encourage countries in the Americas to undertake research and academic work that contributes to the UN Sustainable Development Goals and other areas related to the UN-GGIM Americas specific agenda.
- **Encourage** the **development and sharing** of geospatial analytical <u>tools and technologies</u> in the Americas.

### Organization:



Decide on the management of ANA and coordinate tasks.

Define general guidelines, membership applications and academic actions.

### Membership:

WHO?

Universities, academic institutions, and research centers Person affiliated (faculty, researcher, administrator, student, etc.)

Members of the UN-GGIM World Academic Network

HOW?

Apply through an online application form

Free of charge



#### **Indicators of success:**

#### **Annual Number of:**

members involved (members and affiliates)

universities/research centers answering the questionnaire.

ANA representatives attending UN-GGIM meetings

academic activities promoted by ANA.

# Proposed Activities: Phase 1

**Reviewing** the current UN-GGIM WGs' work plan to **identify areas** that may need support.

**Promoting** America's Network to potential member institutions.

Meeting in Cartagena, Colombia as part of the FIG Commission 7 Conference and Annual Meeting – 4 to 8 December 2017.

www.FIG717.net
FIG Annual meeting



# Proposed Activities: Phase 2

Survey of demands and needs of training courses – UN-GGIM Americas' Members Survey of current offers of degree and postgraduate programs, training courses, etc

Survey resources to give possibilities to make regional training



## Proposed Activities: Phase 3

## Discuss the possibility of a **Regional School of Geospatial Information Management.**

- Joint courses that satisfy the needs of UN-GGIM Americas and Academic Global Network.
- Accreditation: Regional Universities.
- Join researchers of areas in common.
- Postgraduate degree.

## Thank you